

Update on EUMETSAT ocean colour services

Ewa J. Kwiatkowska





EUMETSAT –space data provider for operational oceanography

- Operational data provider for services and end users: weather, climate, oceanography, atmospheric composition (research and operational use)
- User requirements drive the definition of satellite programmes (with ESA, CNES, NASA/NOAA) and data services

Meteosat First Generation (MFG)

Meteosat-5 Meteosat-6

Meteosat-7 1997-

Meteosat Second Generation (MSG)

Meteosat-9

Meteosat-10 2012-Meteosat-11 2015-

Meteosat Third Generation (MTG)

2020-



potential products: turbidity, thermal fronts, upwellings

> case-1 chlorophyll SST, sea ice

ocean colour sea surface winds

Third Party data re-distribution NOAA, NASA, ISRO, Chinese SOA

EPS Second Generation (EPS-SG)

MetOp-A 2006-

MetOp-B 2012-

MetOp-C 2018-

ocean colour SST

climate mission product reprocessing



sea surface winds sea ice SST radiative fluxes

Copernicus Sentinel-3





Jason Ocean Surface Topography

Jason-2 2008-Jason-3 2014-

Jason Continuity of Services (Jason-CS)

2017-



radiative fluxes

significant wave height wind speed sea surface topography

sea surface topography

Ocean colour in EUMETSAT operational services

- Sentinel-3 system developed by ESA with EUMETSAT support
- EUMETSAT future operator of Sentinel-3 under EC/ESA Copernicus programme
- Integration of ocean colour data services into the fully mature operational infrastructure with real time capabilities at EUMETSAT
- Use of EUMETSAT expertise, infrastructure, and global partnerships to provide meteo, climate and environmental data services to users





EUMETSAT new infrastructure building Assembly of Sentinel-3 Marine Centre



Ocean colour applications and users

- Operational ocean colour data services for diverse and evolving applications
- Copernicus MyOcean Marine service delivers marine products and information services, developing an Ocean Monitoring and Forecasting system
- MyOcean user of EUMETSAT satellite data services, future user of Sentinel-3 and Jason-3 data

Coupled ocean-atmosphere and coupled physicalbiogeochemical modelling and NWP link

air-sea heat fluxes – phytoplankton absorption, optical turbidity air-sea CO_2 exchange – carbon flux, CO_2 sources, sinks and transport ecosystem modelling

Climate

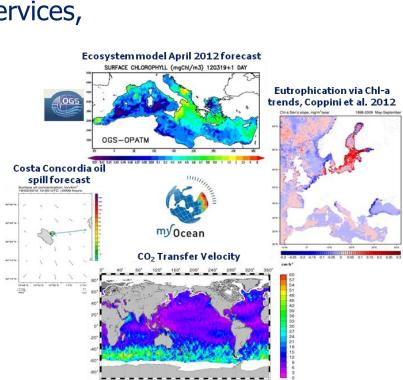
Science

Marine environment monitoring

detection and early warning of harmful algal blooms impacts of natural disasters and human activities sediment load and transport, water transparency monitoring of oil spills eutrophication

Marine resource management

fisheries management and research sustainable aquaculture tourism water resource forecasting water quality



April 2009 - Sept 2014 59 partners, 28 countries

Marine service demonstration, evolution

EUMETSAT end-to-end approach towards meeting user needs



User requirements for operational services

Sustained long-term and uninterrupted provision of satellite data through a set of reliable services

Highest quality of data to serve the diverse applications Highest accuracy and long-term stability of observations Multi-mission data availability

Data consistency with other sensors and missions NRT, delayed mode and reprocessed data distribution Understanding and support to evolving user needs

Close collaboration with users, MyOcean

Ocean colour community support (IOCS meeting)



Satellite instrument calibration (calibration task force)

State of the art science, algorithms and products (IOCCG ECV task force)

Product cal/val (Sentinel-3 Validation Team, with ESA)

Data formats and distribution, including Third Party data

International training and outreach

User consultation for future Copernicus missions (for EC: GMES PURE)



Sentinel-3 Cal/Val activities

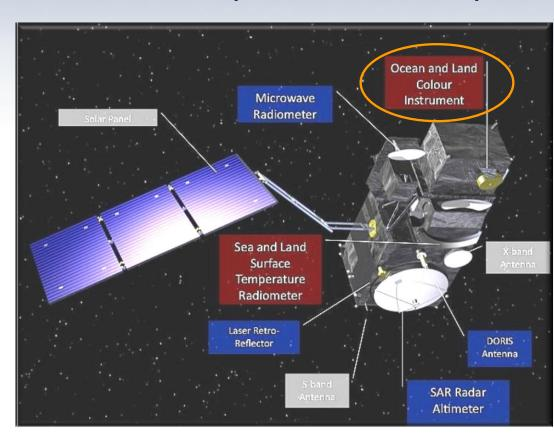
ESA-EUMETSAT planning and preparation for the mission (launch in Nov. 2014)

ESA-EUMETSAT joint Cal/Val Plan

- benefits from community recommendations
- Cal/Val plan version 1 ready and reviewed

ESA-EUMETSAT joint Call for Sentinel-3 Validation Team (S3VT)

- rolling call
- 80 total submissions
- 40 ocean colour submissions
- first workshop 26-29 November 2013
- S3VT subgroups
 - Ocean Colour
 - **Altimetry**
 - Sea Ice and Sea Surface Temperature
 - Land parameters









EUMETSAT Sentinel-3 Marine Centre

ESA leads in the development of Sentinel-3 Space and Ground Segment; EUMETSAT supports the development

EUMETSAT operations for Sentinel-3

- monitoring and control of Sentinel-3 platform and payloads
- acquisition, processing, maintenance and distribution of instrument data and marine products
- support to the marine user community

Operations of Payload Data Ground Segment (PDGS)

- ESA land services
- EUMETSAT marine services

EUMETSAT Marine Centre

• Sentinel-3 ground segment under integration at EUMETSAT HQ (with ESA and Industry)



EUMETSAT Mission Management Marine **Mission Planning** Centre **Routine Quality Control IPF Configuration Help Desk Maintenance of Processing Algorithms** Cal/val activities Provision of cal/val data from cal/val infrastructure **Production of LO products Production of NRT L1 Production of NRT L2 marine products Pick-Up Point (On-line Rolling Archive)** Production of L1/L2 STC & NTC marine products Dissemination of L1/L2 NRT & STC over EUMETCast Long Term Archiving of L0 & L1 products Long Term Archiving of L2 marine products Reprocessing of marine products Routine **Operations** Satellite **Monitoring** Fliaht and Control **Operations** Segment



Sentinel-3 OLCI product summary

OLCI Products Summary for Sentinel-3A and Sentinel-3B (Auxiliary Data excluded)

Product Type	Level	Description	PDGS Product Category
OL_0_EFR	0	Full Resolution ISPs	Internal
OL_0_CR0	0	Calibration with no spectral relaxation	Internal
OL_1_SPC	1	Wavelength characterization from spectral calibration	Internal
OL_1_RAC	1	Dark offset and gain coefficients from radiometric calibration	Internal
OL_1_EFR	1	Full Resolution calibrated top of atmosphere radiances (L1B)	User
OL_2_WFR	2	Full Resolution Marine products and Atmospheric by-products	User
OL_2_LFR	2	Full Resolution Land and Atmospheric parameters	User
OL_1_ERR	1	Reduced Resolution calibrated top of atmosphere radiances (L1B)	User
OL_2_WRR	2	Reduced Resolution Marine products and Atmospheric by-products	User
OL_2_LRR	2	Reduced Resolution Land and Atmospheric parameters	User







Sentinel-3 Level-2 core optical products

Sentinel-3 core optical products	application domain	spatial resolution	measurement source
Normalised Water Leaving Reflectances		300 m, 1.2 km	OLCI
Chlorophyll Concentration for open ocean waters	***	300 m, 1.2 km	OLCI
Chlorophyll Concentration for coastal waters		300 m, 1.2 km	OLCI
Total suspended matter concentration	***	300 m, 1.2 km	OLCI
Diffuse attenuation coefficient		300 m, 1.2 km	OLCI
Coloured Detrital and Dissolved Material absorption	***	300 m, 1.2 km	OLCI
Photosynthetically active radiation		300 m, 1.2 km	OLCI
Aerosol Optical Depth over water		300 m, 1.2 km	OLCI
Aerosol Angstrom exponent over water		300 m, 1.2 km	OLCI
Integrated Water Vapour Column		300 m, 1.2 km	OLCI
Sea Surface Temperature	***	1 km	SLSTR
Land Surface Temperature		1 km	SLSTR
Fraction of Absorbed PAR		300 m, 1.2 km	OLCI
Terrestrial Chlorophyll Index		300 m, 1.2 km	OLCI
Surface Reflectances over Land		300 m	OLCI+SLSTR
Aerosol Optical Depth over Land		300 m	OLCI+SLSTR
Aerosol Angstrom exponent over Land		300 m	OLCI+SLSTR
Vegetation-like Surface Reflectances 1 day Synthesis		1 km	OLCI+SLSTR
Vegetation-like Surface Reflectances 10 day Synthesis		1 km	OLCI+SLSTR
Vegetation Normalised Difference of Vegetation Index		1 km	OLCI+SLSTR









EUMETSAT Sentinel-3 data dissemination: baseline

Near Real Time: EUMETCast

- Digital Video Broadcast using commercial telecommunication satellite services
- low cost, standard VSAT (Very Small Aperture Terminal, > 4000)
- 3 hour near-real timeliness for Sentinel-3
- access to integrated marine data stream: weather, ocean

Long-term archive

- U-MARF (Unified Meteorological Archive and Retrieval Facility)
- two last baselines of all products

On-line data access (ODA)

rolling archive: last 1 month of data



EUMETCast Coverage

EUMETCast Europe

EUMETCast Africa AB-3, C-Band

EUMETCast Americas

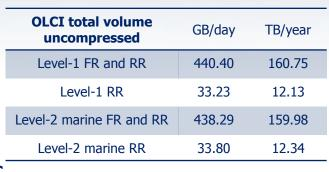
NSS 806, C-Band

EB-9, Ku-Band

EUMETSAT Product Navigator

- Central service for all EUMETSAT data and products
 http://www.eumetsat.int/Home/Main/DataProducts/ProductNavigator/
- Data search and data ordering
 Product Dissemination Units over regions of interest product subsets containing user-selected parameters
- Distribution from the long term archive
- Subscription to EUMETCast dissemination services

Search	Extended search							
▶ Simple search	How do you want to search?							
Extended search	Collection Type	Societal Benefit Area	Category					
Browse by theme	Dataset	Ecosystems Energy Heath	Software					
Settings	Document		Temperature Vegetation					
▶ Help		Water Weather	Wave Wind					
▶ Feedback	Product Provider	Dissemination	Product Status					
▶ Reset	EUMETSAT	EUMETCast 💌	Operational					
	Satellite	Instrument						
	MSG	SEVIRI						
				12000000				
	Collection Reference	Collection Name	Description	Acronym				
				Show Acronym List				
	Time Range							
	from to							
	Spatial Extent							
	Define Area of Interest	North Coordinate 0.0 West Coordinate 0.0 South Coordinate 0.0						
	Remove Area of Interest							





helpdesk ops@eumetsat.int





- EUMETSAT: user-driven agency/programmes
- Involvement in ocean colour through Copernicus Sentinel-3 development and operations; in cooperation with ESA and the EC
- Operations and data services in support of Copernicus and worldwide user community
 - operations/exploitation of Sentinel-3 marine mission
 - delivery of ocean colour data services: Sentinel-3 and Third Party missions (e.g. VIIRS Suomi NPP with NOAA/NASA)
 - easy real time access through low cost VSAT: EUMETCast integrated real time data stream
 - emphasis on quality of data and service; importance of user requirements and community recommendations

Looking forward to serving ocean colour users and the community!

